

NPSTORET Stations



University of Virginia non-NPS watersheds

Sorted by ID

ID: BO10 Name: North Creek (Lower Reach)

Primary Type: River/Stream

Latitude: 37°32'27.96" North (37.5411°) **Longitude:** 79°36'32.544" West (79.60904°)

Geo. Method: GPS-Unspecified Datum: North American Datum 1983 Acc: Map Scale: 1:24000 Elevation: 1090 ft Method: Topographic Map Interpolation Datum: Elevation From Mean Sea-Level Acc:

County: BOTETOURT State: VA HUC: 02080201 NRSC ID: NHD:

Water Depth: 0.5 ft Est. Date:

Drainage Area: Contributing Drainage Area:

Description: Lower reach of North Creek.

25 yards above FR59 (third bridge crossing) heading upstream.

Tag #: 215

Tag tree: 15" DBH Sycamore in middle of the channel.

Travel Directions: Take VA614 (Jennings Creek Road) through Arcadia, entering Jefferson National Forest. Turn left on FR59,

and park after reaching third crossing of stream on FR59. Site is 25 yards above. Tag tree is in the middle of

the channel, visible from bridge.

Secondary ID:

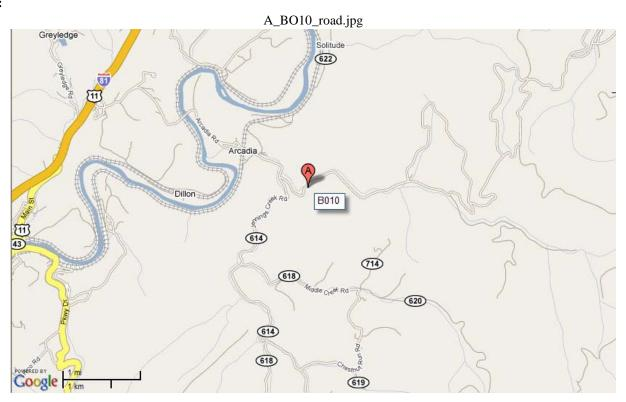
Projects: VT3S1987: 1987 VTSSS Statewide Survey

VT3S2000: 2000 VTSSS Statewide Survey

Groups:

WQ Standards:

Pictures:



Tuesday, August 04, 2009 Page 5 of 14

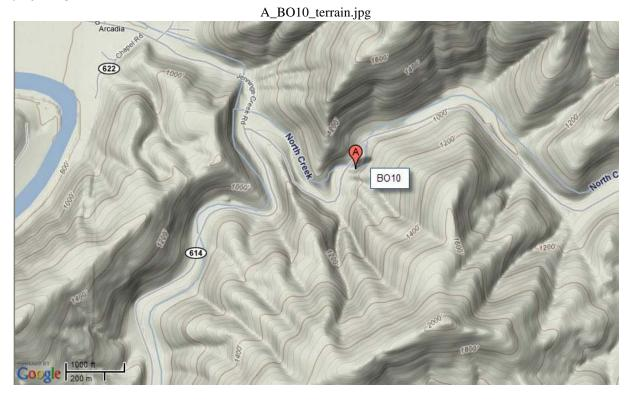


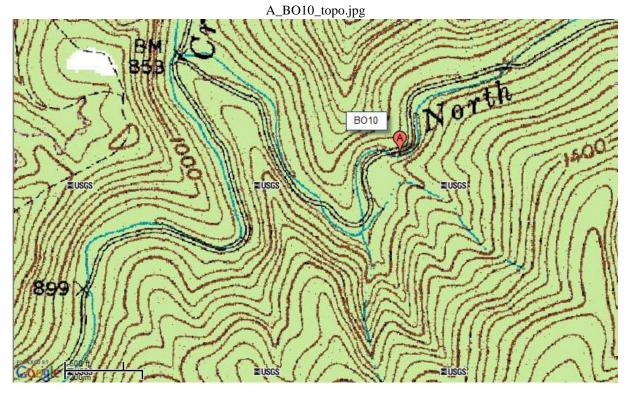
NPSTORET Stations



University of Virginia non-NPS watersheds

Sorted by ID





Tuesday, August 04, 2009 Page 6 of 14



NPSTORET Stations



University of Virginia non-NPS watersheds

P4290502.JPG, 4/29/2009



Looking downstream at site. FR59 bridge over stream in background. Tag tree in blaze orange in foreground. P4290504.JPG, 4/29/2009



Looking upstream. Tag tree in middle of channel, in blaze orange.

Tuesday, August 04, 2009 Page 7 of 14